Directions and Accommodations AFRL/VA and AFOSR supported

The Ohio State University

Collaborative Center of Control Science (CCCS)

Hotel Information

The Blackwellhttp://www.theblackwell.com/about/2110 Tuttle Park PlaceColumbus, Ohio 43210

Phone: 614-247-4000 Call for reservations, toll free: 866-247-4003

Location: On the east side of Tuttle Park Place Ave. between Lane Ave. and Woody Hayes Dr. See directions below.

Holiday Inn on the Lane 328 W. Lane Ave. Columbus, Ohio 43210 http://www.holidayinnosu.com/

Phone: 614-294-4848 Call for reservations, toll free: 800-465-4329

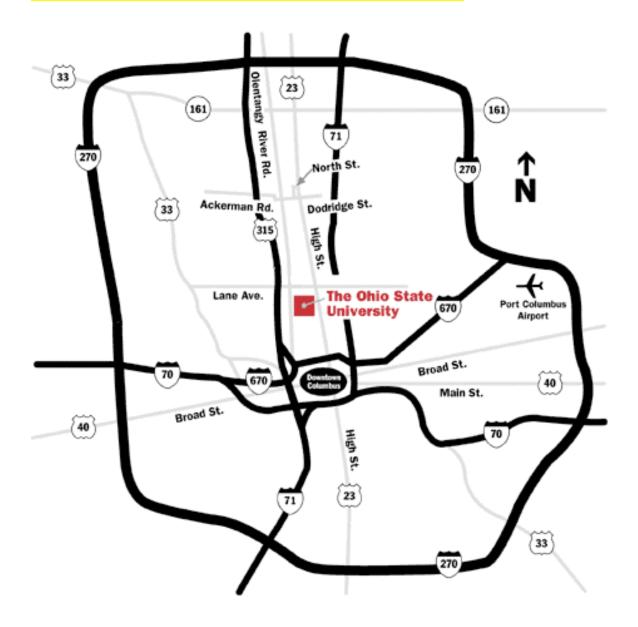
Location: On the north side of Lane Ave., east of 315 (and of Olentangy River Rd.) and just west of Tuttle Park Place Ave. See directions below.

Alternate Hotel: The University Plaza Hotel - http://www.universityplazaosu.com/ 3110 Olentangy River Rd. Columbus, Ohio 43202 Phone: (614) 267-7461

Location: Go north on Olentangy River Rd. from Lane Ave., about a mile and on right hand side.

For more information on accommodations, see http://www.osu.edu/visitors/

Directions to The Ohio State University*



Directions to OSU Campus:

From the north:

Take any major highway to I-270. Take I-270 to SR 315 south. From SR 315 south, exit at Lane Avenue and turn left.

From the south:

Take any major highway to I-71 north. Take I-71 north to SR 315

north. Exit at Lane Avenue and turn right.

From the west:

Take any major highway to I-70 east. Take I-70 east to I-670 east to SR 315 north. Exit at Lane Avenue and turn right.

From the east:

Take any major highway to I-70 west. Take I-70 west to SR 315 north. Exit at Lane Avenue and turn right.

From Port Columbus International Airport:

Take I-670 west to SR 315 north. Exit at Lane Avenue and turn right.

* From OSU Visitor Guide. For more details, if you have access to the web, click here.

Directions to The Blackwell Hotel and Holiday Inn

- 1. Go east on Lane Avenue from SR 315.
- 2. Holiday Inn is on your right (north) after you cross the river.
- 3. Blackwell: Continue past the Holiday Inn and take a right on Tuttle Park Place.
- 4. The Blackwell is on the east side of Tuttle Park place, immediately on your left (i.e., at the corner of Tuttle Park Place and Woody Hayes Dr.).

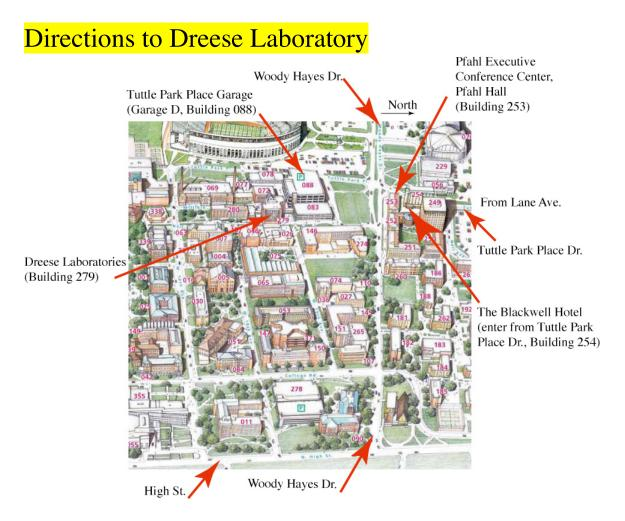
See map below for more details:

The Blackwell is Building 254

Pfahl Hall, Pfahl Executive Conference Center is Building 253

Holiday Inn on the Lane is the cream and white-topped building in the top-right corner of the map below.



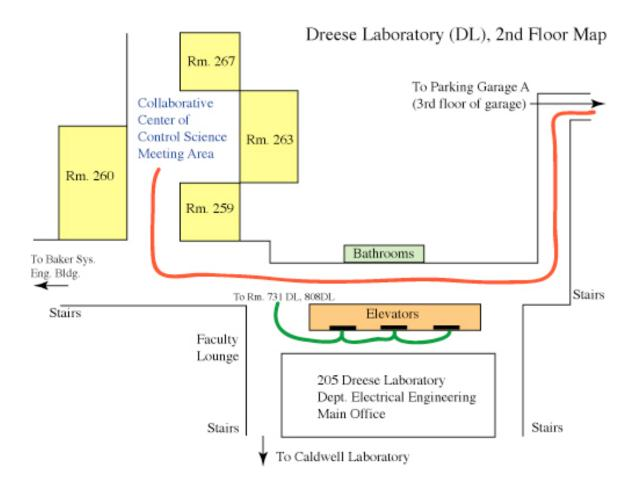


Go east on Lane Avenue from 315.

Turn right on Tuttle Park Place (road next to stadium) and then turn left into Garage D (Tuttle Park Place Garage).

You may walk to Dreese Laboratory, which is nearby, just to the southeast of the Tuttle Park Place Garage (see above map).

Directions to Dreese Laboratory Second Floor (normally used for 6 Month Review)



Directions to the Longaberger Alumni House

Start from the above directions to get to Lane Ave.

Go East on Lane Ave. from SR 315.

Proceed to Olentangy River Rd. (less than one mile) and take a left (i.e., go north) on Olentangy River Rd.

For the Longaberger Alumni House take the first entrance on the right and it is the first building on the right.

For more information, see: http://www.ohiostatealumni.org/longaberger/directions.php3

Directions to OSU Aeronautical and Astronautical Research Laboratory / Gas Dynamics and Turbulence Laboratory:

Coming from Campus, take SR **315** North, exit at **Bethel Rd**. Drive *westward* to **Godown Rd**. (about 1 mile). Turn *right* (*North*) onto **Godown Rd**. Drive approximately 0.5 mile, turn *left* (*West*) onto **West Case Rd**. Drive approximately 1.25 miles.

Just past OSU Airport (Don Scott Field, see below) and the fire department, turn *right* into the Aeronautical and Astronautical Research Laboratory (AARL) parking lot. Park in a visitor parking space. Gas Dynamics and Turbulence Laboratory (GDTL) and GTL are located within AARL. Room 100, the conference room, is located just inside the main entrance to the left.

